

RTSP Presentation to the Technical Advisory Group January 19, 2012

Appendix 1: Phase I Strategies



Base Case Definition

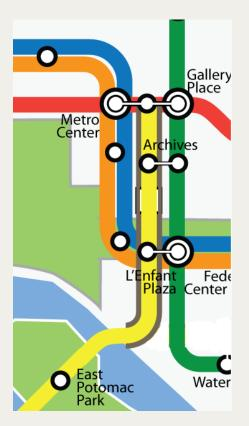
- MWCOG 2009 Adopted CLRP (2009 -2030 projects)
 - District of Columbia
 - Anacostia Streetcar Phase 1
 - K Street Busway
 - Maryland
 - Bus Enhancements: University Blvd and Views Mill Road
 - Corridor Cities Transitway: Shady Grove COMSAT
 - Purple Line: Bethesda New Carrollton
 - Virginia
 - Cherry Hill VRE Station
 - Columbia Pike Streetcar: Skyline Pentagon City
 - Crystal City/Potomac Yard Transitway
 - I-495 HOT Lane Transit Service
 - Potomac Yard Metro Station
 - Silver Line to Loudoun County
- Round 7.2a Land Use
- Increase train frequencies to maximum supported by infrastructure
- Reallocate Orange/Silver/Blue line frequencies to serve demand
- Extend Silver Line to Largo
- Route Orange Line to New Carrollton
- Revise Blue Line on 14th Street Bridge to Yellow Line 2





Metrorail: Separate Yellow and Green Lines

New Yellow Line on 10th Street NW, to Red Line



Split Yellow Line to maintain current alignment and add new line on 2nd Street SE/NE

New Yellow Line on 2nd
Street SE/NE to Union
Station, up North
Capitol Street.







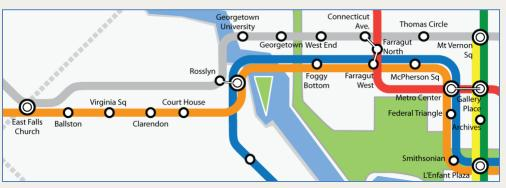
Metrorail: New Rosslyn Tunnel



New Blue Line along M Street, NW, and New Jersey NW and H St NW/NE



New Blue Line along M Street, NW, Constitution Avenue and H St NW/NE



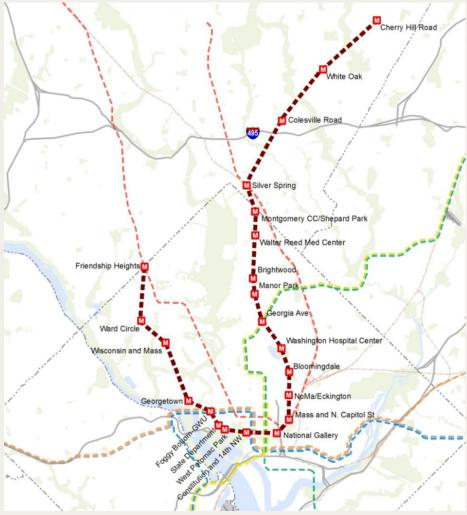
Relocated Silver Line with Ballston-Rosslyn Bypass





Metrorail: Brown Line

New Brown Line along Wisconsin Ave, Constitution, and Georgia Ave.





Regional Transit System Plan

Metrorail: Beltway Line

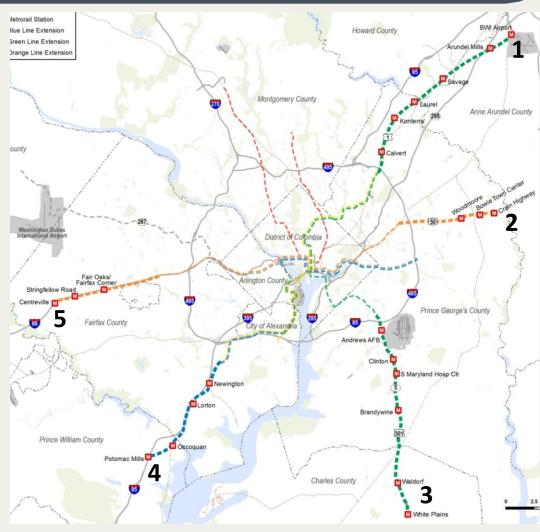






Metrorail: Extensions

- 1. Green Line to BWI
- 2. Orange Line to Bowie
- Green Line to Charles County
- 4. Blue Line to Potomac Mills
- 5. Orange Line to Centreville

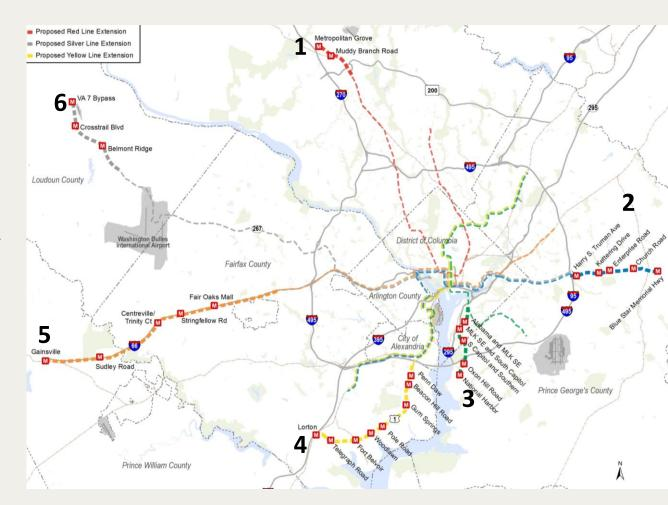






Metrorail: Extensions

- Red Line to Metropolitan Grove
- 2. Blue Line to Bowie
- Green Line to National Harbor
- 4. Yellow Line to Lorton
- 5. Orange Line to Gainesville
- 6. Silver Line to Leesburg







Metrorail: Interline Connections

- Courthouse Arlington Cemetery
- Arlington Cemetery –L'Enfant Plaza
- 3. Pentagon Waterfront SEIU
- Orange and Silver at West Falls Church



Three new rail services:

- 1. VA-772 to Mount Vernon Square using connectors 1 and 2 (Silver1)
- 2. Dulles to Branch Avenue using connectors 1, 2, and 3 (Green2)
- 3. Dulles to Vienna using connector 4 (Silver2)



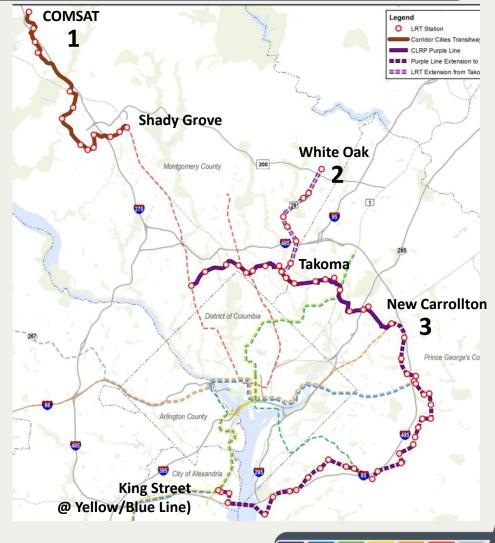


Infill Stations



Light Rail

- Corridor Cities
 Transitway Revision:
 Shady Grove –
 COMSAT
- Purple Line Spur: Takoma – White Oak
- Purple Line Extension:
 New Carrollton Alexandria

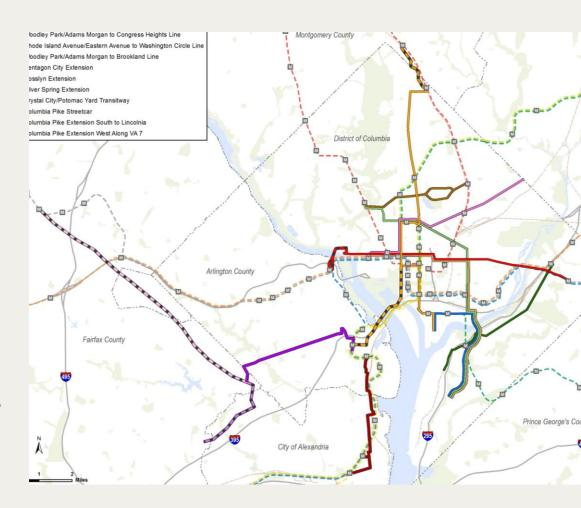






Streetcar

- 1. 37-mile District network
- 2. Connect
 - SW Pentagon City
 - Georgetown Rosslyn
 - Georgia Ave Silver Spring
- 3. Extend
 - Columbia Pike Lincolnia
 - Columbia Pike Tysons
 - CCPY to King Street

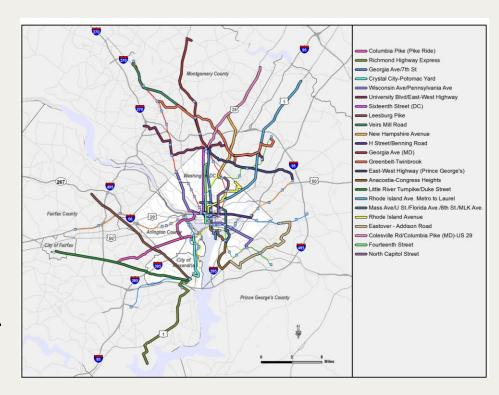






Priority Corridor Network (PCN)

- Based on networks developed for Priority Corridor Network (PCN) study
 - New routes coded as a limited stop BRT mode
 - Improved running times for existing background bus service as per PCN
- PCN Routes operated at 10minute peak and 15-minute offpeak frequency







Enhanced Priority Corridor Network

- Priority Corridor Network
- Montgomery BRT network
- NoVa BRT network
- Extend select PCN routes to core and new markets
- Interline PCN routes where possible
- Improve operations with off-board fare payment and express BRT
- Enhance commuter rail
 - Extend MARC to Crystal City
 - Extend VRE to Haymarket
 - Add bi-directional and off-peak service

